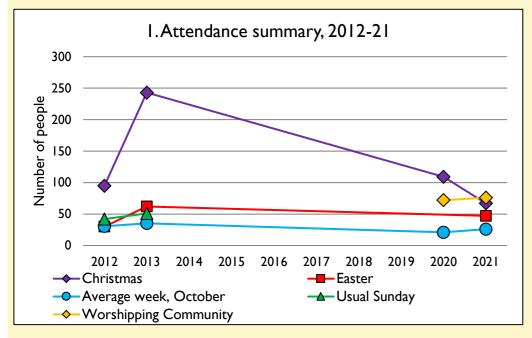
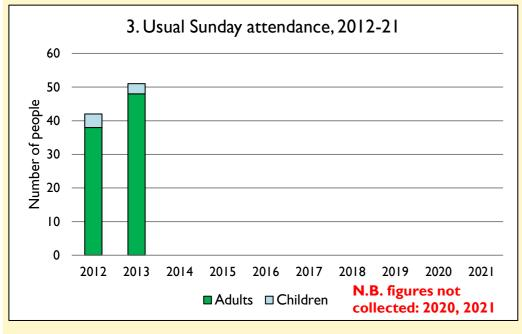
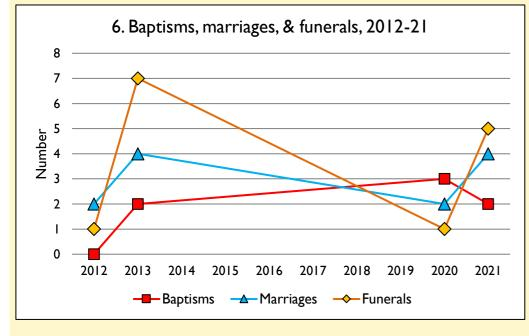
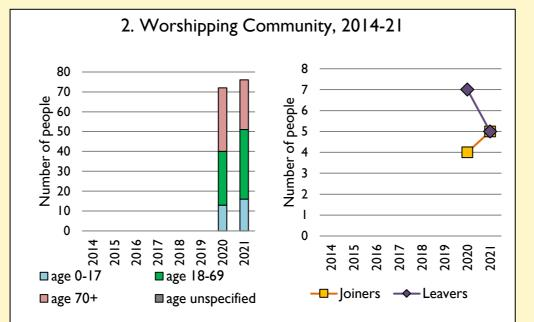
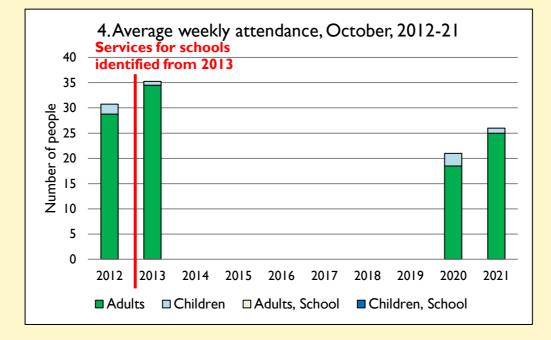
Dashboard for the parish of Tunstall: St. John the Baptist and Melling: St. Wilfred and Leck: St Peter in the Deanery of Tunstall Parish census and deprivation summary

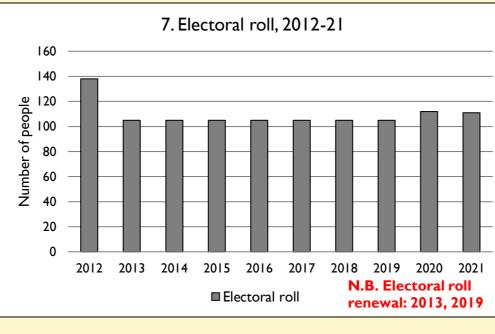




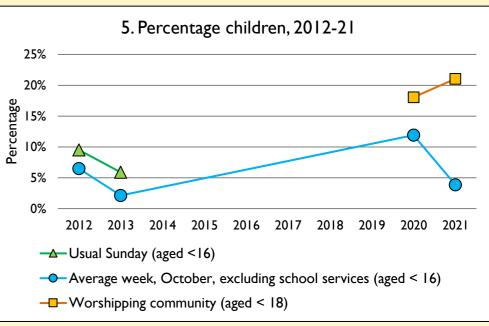








For more detailed census & deprivation info: see http://arcg.is/IRaS4CS https://www.churchofengland.org/researchandstats and http://www2.cuf.org.uk/poverty-england/poverty-map Number of churches in parish (2022): 3 Parish code: 530305



Variations in attendance from year to year may be the result of changes in the number of churches that submitted returns, or changes in parish/benefice structure. Number of churches included in returns: 2012 2; 2013 3; 2014 0; 2015 0; 2016 0; 2017 0; 2018 0; 2019 0; 2020 2; 2021 3. Produced by the Research and Statistics Unit, Church House, Great Smith Street, London SWIP 3AZ. Date of production: 25/5/22. Every effort has been made to ensure that data are reliable. We would be pleased to be notified of any significant errors or omissions by email to statistics.unit@churchofengland.org

	Parish population (2018): 1089			
		Parish	Diocese	National
-	% aged 0-17	23%	21%	21%
	% aged 18-44	20%	35%	37%
	% aged 45-64	35%	26%	25%
	% aged 65 & over	22%	18%	16%
-	% Christian	76%	67%	59%
	% non-Christian religion	۱%	9%	9 %

Parish deprivation rank (IMD, 2019): 7799

(1=most deprived parish in the Church of England, 12,307=least deprived)

This dashboard contains figures as submitted by churches currently in the parish Attendance statistics: taken from annual Statistics for Mission returns.

Average weekly attendance: attendance at Sunday and midweek church services & fresh expressions in October; Figs 1 & 5 do not include attendance at services for schools. Easter: Easter Eve & Easter Day; Christmas: Christmas Eve & Christmas Day.

Baptisms: all baptisms & thanksgivings.

Marriages: marriages and services of prayer & dedication after civil marriages.

Funerals: those held in church & at crematoria/cemeteries.

Because of pandemic-related church closures, Easter figures were not collected in 2020.

Census data: taken from the 2011 national Census and the 2018 population update. Deprivation statistics: IMD taken from the English Indices of Deprivation, published by the Ministry of Housing, Communities & Local Government, Sept 2019.

The above statistics have been mapped onto parish boundaries so are approximations. For more information, see:

https://www.churchofengland.org/researchandstats

Follow us on Twitter: @cofestats

